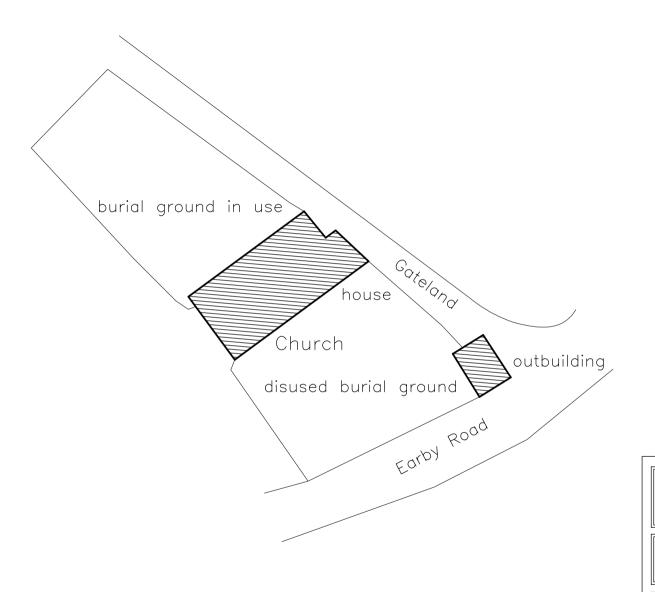


1:12,500

Figure 1: Location maps

Reproduced by permission of Ordnance Survey® on behalf of the Controller of Her Majesty's Stationery Office.

© Crown Copyright. All rights reserved. Licence no: AL100034008



INGHAMITE CHURCH EARBY ROAD SALTERFORTH LANCASHIRE (NGR: SD 889454): HISTORIC BUILDING RECORD

FIGURE 2: SITE PLAN

SCALE: APPROX 1:500

DATE OF SURVEY: OCTOBER 2010

STEPHEN HAIGH Buildings Archaeologist

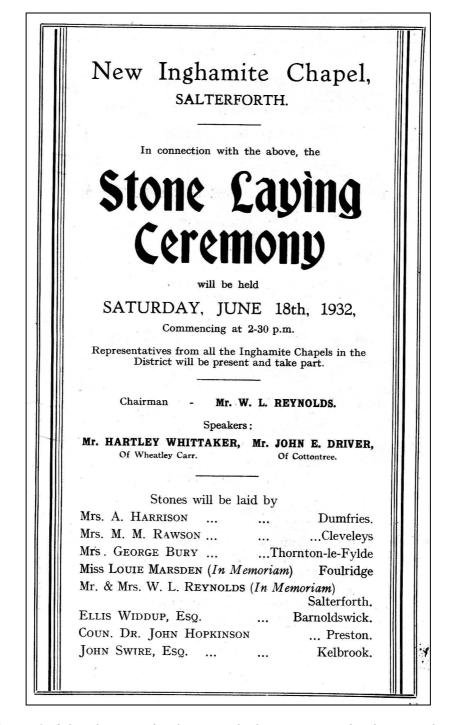


Figure 3: Advertisement for the stone laying ceremony for the new chapel



Figure 4: An old postcard showing the original chapel, before rebuilding (in the possession of Mr Blades)




Figure 5: An old photoraph from the early 20th century, showing the chapel before rebuilding (copy in the possession of Mr Blades)

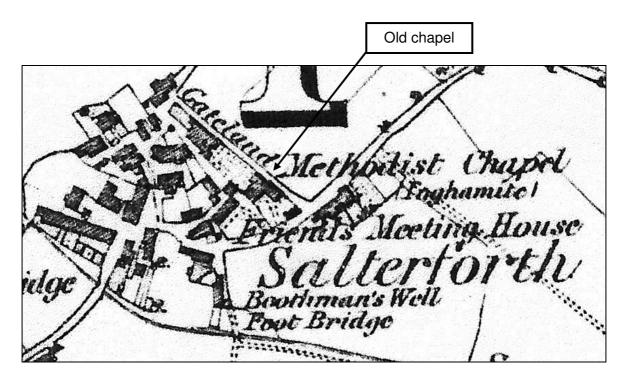


Figure 6: Ordnance Survey 1:10560 map (enlarged to approx 1:2500) Published 1853 (surveyed 1848-50); sheet number 184

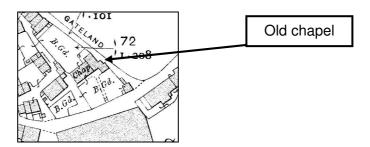
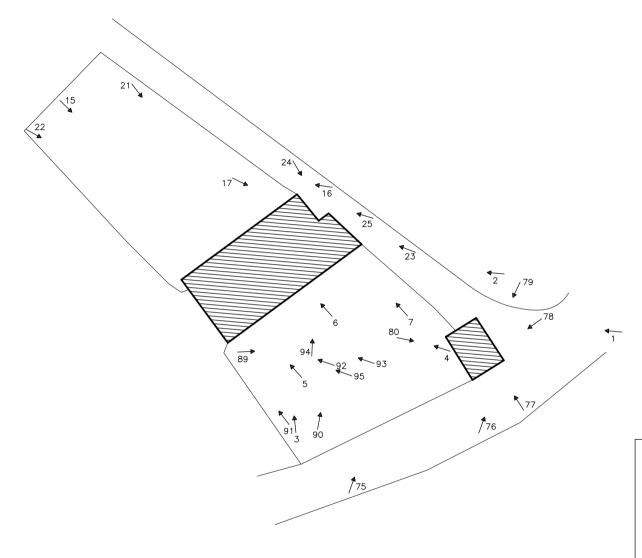


Figure 7: Ordnance Survey 1:2500 map; published 1909 (revised 1906-7) Sheet no: Yorkshire [West Riding] 184.5



→ 1: photograph direction and number

INGHAMITE CHURCH EARBY ROAD SALTERFORTH LANCASHIRE (NGR: SD 889454): HISTORIC BUILDING RECORD

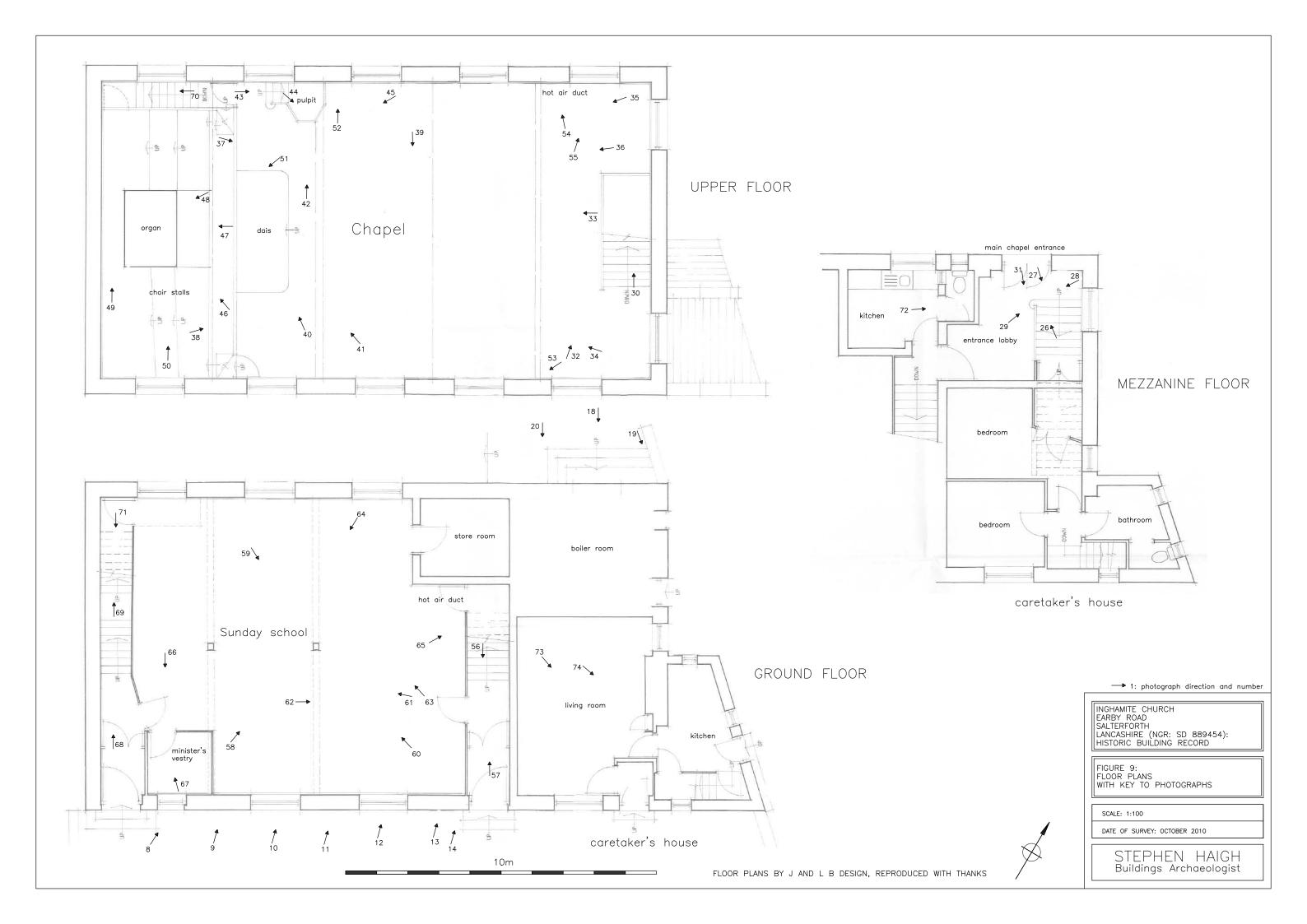
FIGURE 8: SITE PLAN WITH KEY TO PHOTOGRAPHS

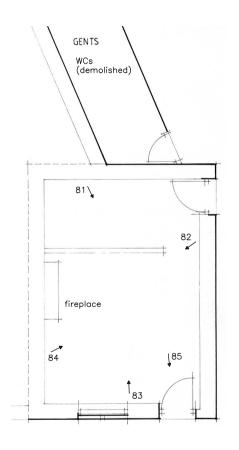
SCALE: APPROX 1:500

DATE OF SURVEY: OCTOBER 2010

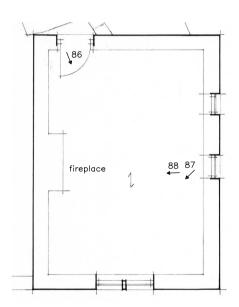
STEPHEN HAIGH Buildings Archaeologist

50m









FIRST FLOOR



↑1: photograph direction and number

INGHAMITE CHURCH EARBY ROAD SALTERFORTH LANCASHIRE (NGR: SD 889454): HISTORIC BUILDING RECORD

FIGURE 10: FLOOR PLANS (OUTBUILDING) WITH KEY TO PHOTOGRAPHS

SCALE: 1:100

DATE OF SURVEY: OCTOBER 2010

STEPHEN HAIGH Buildings Archaeologist

10m

FLOOR PLANS BY J AND L B DESIGN, REPRODUCED WITH THANKS